Once you submit your locate request, a Confirmation Ticket will be emailed to you in a PDF.

۲

WIHAE HAPPENS TIHA

The confirmation ticket will include all the ticket details you provided with an image of the mapped location of the excavation site. Here you will also find a list of the utilities notified of your proposed excavation, with their contact numbers. You will need these numbers should you have to communicate with the utilities directly.

After your request is submitted, CBYD will transmit the ticket to the utilities in the area of excavation. **Utilities have from the time they receive the request to your start date to respond.** Their response could be an onsite visit to mark their underground lines with paint and/ or flags, or to mark the proposed area of excavation as "clear" of their underground lines.

Some utilities may provide this --> information via phone call or email.

Make sure that your property is accessible. The utilities will only identify the facilities that they own or operate, not privately installed lines or facilities. **More information on**

Private Lines is available on CBYD.com

Follow us on social media!



THE COPE Each utility locator uses a different color PAINT or FLAG to mark their underground facilities.

Gas/Oil/Petroleum Sewer Water Reclaimed Water Internet/Communication/TV Temporary Survey	Electric	Proposed Excavation
	Internet/Communication	/TV Temporary Survey
Gas/Oil/Petroleum Sewer	Water	Reclaimed Water
	Gas/Oil/Petroleum	Sewer

Private lines

Private lines are owned and maintained by the property owner and NOT the Utility or service provider. **CBYD member Utilities and Municipalities are not responsible for marking underground lines they do not own or operate including private lines.**

Water, sewer and storm drain lines are marked within the road or the right-of-way, shoulder of road and sidewalk to the meter. Lines from the right-of-way or meter to the residence or business are typically privately owned and would need to be located by a hired private line locator. A list of private line locators can be found on CYBD.com.

You would need to hire a private LOCATOR to identify privately owned lines on your property.

Private lines are maintained by the property owner and not the utility or service provider.

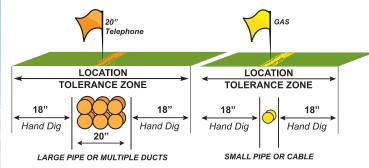
Secondary water, _________ sewer or electric are PRIVATE LINES.

Shed

()

Well

Tolerance zone



You have an obligation to honor all time/marking requirements and then to dig in a reasonable and prudent manner, taking all reasonable and required precautions to avoid damaging underground facilities.

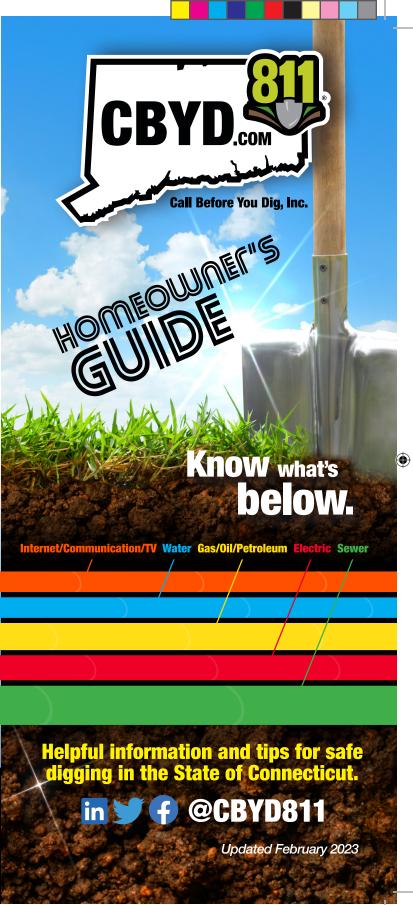
It is suggested that you follow current industry practices, such as hand digging and/or vacuum excavating within 18 inches on either side of a marked underground facility.


> Hand digging is mandatory when working within the tolerance zone of natural gas facilities.

Primary electric, gas and communication lines will be marked by utilities.

Home

Water and Sewer from the meter to the house are **PRIVATE LINES**





Contacting Call Before You Dig is FREE. SAFE and it's the LAW!

"Excavation" and "Digging" are the same thing. It is a common misconception the Call Before You Dig service is ONLY for contractors and utility companies.

Our service is for everyone to use and is the responsible way to break ground. The consequences of unsafe or careless digging practices are real and often costly - in terms of personal injury and damage to underground utility lines, property and the environment.

What is CBYD?

Call Before You Dig, Inc. (CBYD) is a non-stock, not-for-profit organization comprised of public utility companies and municipalities within Connecticut. Our free service provides professional excavators and homeowners with a contact center to request underground facility markings by utility owners.

CBYD serves as a communication link for anyone excavating in our state. We will process a ticket with information of your project to the utility owners in the area of excavation. It is then the responsibility of utilities to mark or identify their underground facilities at the excavation site.

Call Before You Dig, Inc. DOES NOT mark the underground utility lines.



Anyone planning an outdoor project that requires excavation with mechanized or powered equipment MUST contact CBYD before they begin the work.

Issues related to proposed excavation depth, working on public or private property and project size are not valid legal exemptions from utilizing the CBYD service. When in doubt, visit our website; www.CBYD.com to find more information on the state laws and regulation.

CBYD strongly encourages anyone using hand tools for their project to request a utility locate. Hand tools such as a spade, axes, shovels and the like can easily damage underground utility lines and cause you harm. Contact CALL BEFORE YOU DIG for:

PLANTING TREES or SHRUBS **DECKS and PATIOS FENCES** SWIMMING POOL **HOUSE ADDITION** DRAINAGE **MAILBOX POST**

GARDENS IRRIGATION **ELECTRIC DOG FENCE** FOUNTAINS **TENT ANCHORS OUTDOOR LIGHTING**





According to state law,

the person conducting the digging, or the responsible party, is required to contact CBYD with the locate request information a minimum two full working days (excluding weekends and observed holidays) in advance of the proposed start date of excavation.

See start date chart on the next page.

Please be prepared to provide the following information for your submitted locate request.



Your name, address, phone number and email address are all needed to complete the user registration.

The type of Ticket (Routine or Emergency), type of work, type of activity and excavation method.



The start date of excavation and estimated completion date.



Is the area Pre-Marked in white paint/stakes/flags?

By law, you must pre-mark your work area in white paint; white tipped stakes or flags before you call us. The purpose of pre-marking is to assist the utility locators determine the scope of your work and identify their pipes or cables more efficiently.



The street address and the nearest intersecting street.

If you do not have a street address, you must provide a street and nearest intersection and provide compass direction with footage to the excavation area.



Excavation Remarks and Details.

you will need to provide details of the excavation that could include landmarks, footage and compass directions or specific instructions to access the excavation site.

۲

